Rushen Churchyard

Overview

The churchyard at Rushen has been extended at least four times in its history and is due a further extension in 2016. The oldest part of the churchyard is situated around the church, with the first two extensions being known as the 1899 Old Yard¹ and the 1899 Yard. Two further extensions are on the opposite side of Barracks Road; namely the 1926 Yard and the 1967 Yard. The locations of these yards are depicted in the map shown in Figure 1.

It is hoped that this document will be of benefit to visitors to the churchyard and also to funeral directors and stone masons when locating a grave.

Grave Plot Numbers

Each grave has a unique plot number and these are shown in the subsequent maps (Figure 2 to Figure 8). To reference a grave plot the name of the yard is followed by the plot number. For example, the grave plot number 1926 / 638 is the 638th grave in the 1926 Yard and is the first grave on the left hand side immediately next to the entrance from Barracks Road (see Figure 7).

Rev. Joe Heaton April 2016.

List of Figures

Rushen Churchyard showing all the different yards	2
The Rushen Old Yard (Southside)	3
The Rushen Old Yard (Northside)	
The 1899 Old Yard	5
The 1899 Yard	6
The Ashes Plots (in the 1899 Yard)	7
The 1926 Yard	8
The 1967 Yard	9

¹ This is probably the 1869 Extension referred to by Rev. C.H Leece in *Kirk Christ, Rushen*, p15.



Figure 1: Rushen Churchyard showing all the different yards.

.

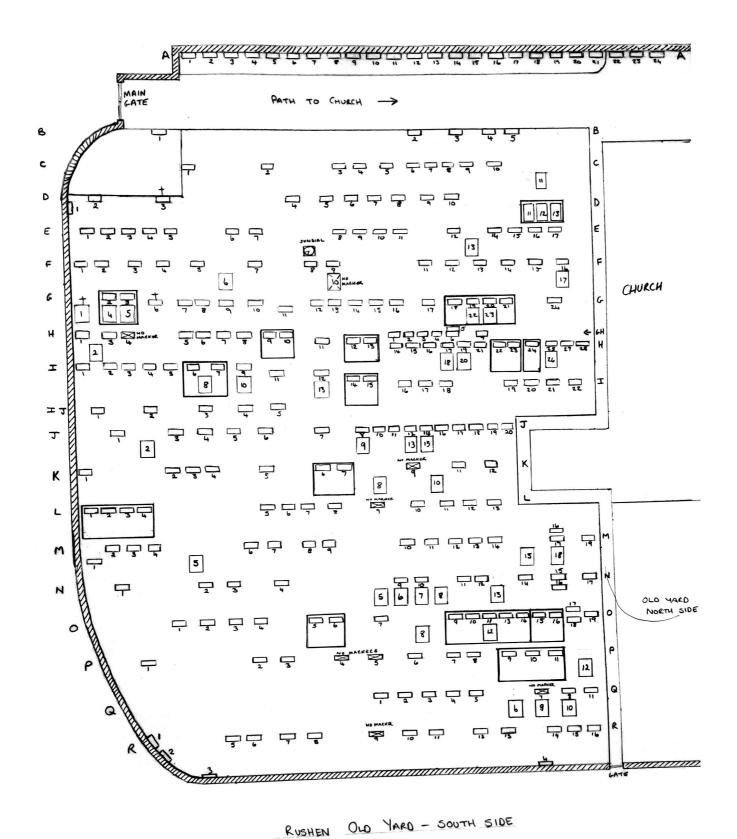


Figure 2: The Rushen Old Yard (South side)

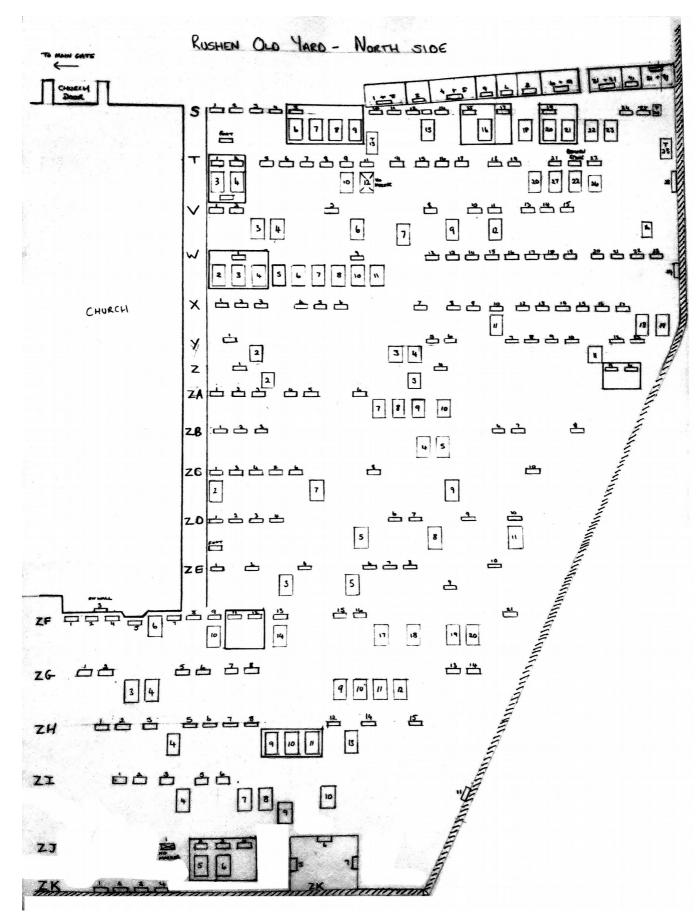


Figure 3: The Rushen Old Yard (North side)




Figure 4: The 1899 Old Yard.

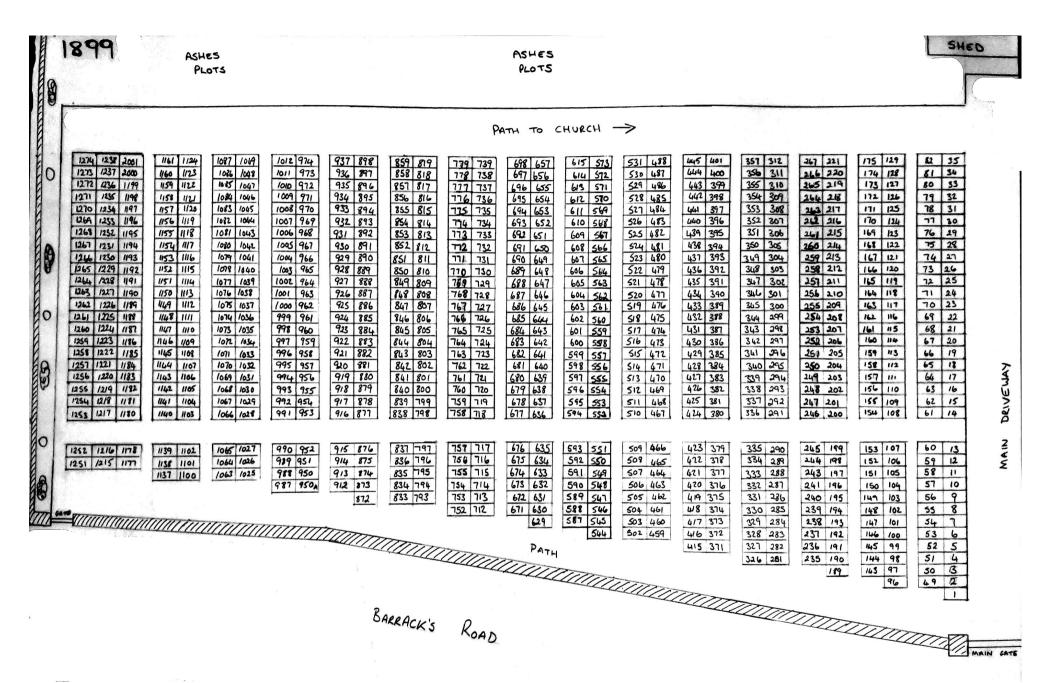


Figure 5: The 1899 Yard.

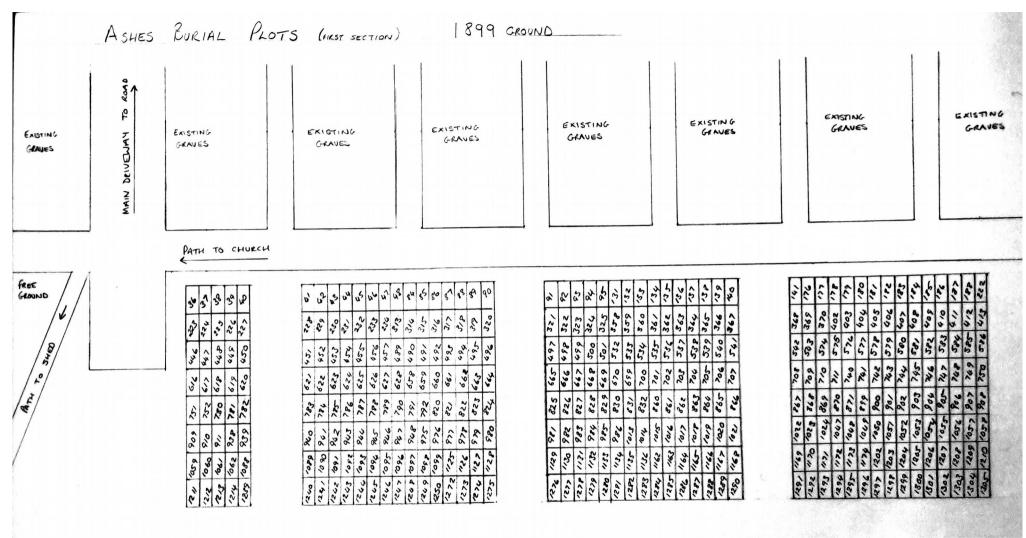


Figure 6: The Ashes Plots (in the 1899 Yard).

	-	A .
		7/
- 1	Y	IA
		LU

~				RD					
772 Lange			T	mining	minne	imminute.	aramari,	committee of	m
	,							-	1
		176 177							44
	-					-		-	14
_		174 179		-	1		J		U3
		173 180							43
				-					43
	-				-			175	43
				-					43
	1.40								43
					-3				43
	-								45
									42
	77	-				1			42
									42
	1	-					-		421
	1							-	42
									42
	1	+					-		42
									427
									42
	1/2 /53	-		200 241	-		+	376 417	42
6 67 110	111 154	155 198		199 242	243 286	287 330	331 374	375 418	419
DE PATE					SIDE	PATH			-
35 1 528 529	572 573	616 617		660 661	704 705	748 749	792 793	736 837	880
	571 574.	65.618							87
	\$10 575	614 619							81
88 525 532	569 576	613 620		657 664	701 708	745 752	789 796		67
89 524 533	568 577	612 621		656 665	700 709	744 753	788 797		87
90 523 534	567 578	611 622		655 666	699 710		787 798	100000000000000000000000000000000000000	87
	1			654 667	698 711	742 755	786 799	830 843	87
			MAIN	653 668	697 712	741 756	785 800	829 864	27
			PATH	652 669	696 713	740 757	784 801	828 845	87
	- 30			651 6.70	695 714	739 758	783 802	227 846	87
				650 671	694 715	738 759	782 803	826 847	870
					693 716	737 760	781 804	825 848	869
						736 761	180 805	824 849	16
					1		779 806	223 250	86
		-						822 831	86
							808 117	821 852	88
	-							820 853	86
				-			THE RESERVE AND ADDRESS OF THE PARTY OF THE		86
_							774 811		86
<u> </u>						100		Mary will be the second second	86
					-				86 85
-1 301 330	321 374	0 10 1000		031 000	100 1120	LIET (110)	THE GIVE	通出地图图:27 4]	-
\$	3 3				Ó	A	a	1	
3		N		W a	9	C.	23		
				die					
	minne			M	Jimmer Z	*******	THE PERSON NAMED IN COLUMN TWO AND THE PERSON NAMED IN	11 11 15 15 15 15 15 15 15 15 15 15 15 1	1.15.15.15
2 1 1 1 1 1 1 1 1 1 1 1 1 1 1 1 1 1 1 1	65 68 109 66 109 67 110 68 69 109 68 109 69	\$ \$\frac{8}{8}\$ \ \frac{8}{9}\$ \ \frac{1}{32}\$ \ \frac{1}{53}\$ \ \frac{1}{34}\$ \ \frac{1}{12}\$ \\ \frac{1}	88 89 131 134 175 178 178 185 195 194 185 197 196 197 196 197 196 197 196 197 196 197 196 197 196 197 196 197 196 197 196 197 197 198 198 198 198 198 198 198 198 198 198	#5 #8 #89 /32 /83 /76 /77 /78 /75 /78 /75 /78 /75 /78 /75 /78 /75 /78 /75 /78 /75 /78 /75 /78 /75 /78 /75 /78 /75 /78 /75 /78 /75 /78 /75 /78 /	Section Sect	\$\frac{6}{127}\$ \$\frac{6}{127}\$ \$\frac{6}{127}\$ \$\frac{1}{127}\$ \$\frac{1}{127}	See	Section Sect	1. 1

Figure 7: The 1926 Yard.

900		176/
300 [022] 821] 766 765	The state of the s	
897 833 830 767 764 690 689 596 595		The state of the s
896 834 829 768 768 691 688 597 594	SIA SO9 1417 416 1327	
	SII SOR 418 415 330 328 243 242 157 156 82	50 49
794 826 827 770 761 693 686 599 592	512 507 419 414 331 327 244 241 158 155 83 81	
893 837 826 77/ 760 646 685 600 597	513 506 420 413 332 326 245 240 159 154 84 80	52 63
382 338 325 772 759 695 684 601 590	514 505 421 412 333 325 246 239 160 153 85 79	50 0
3 891 839 824 773 758 696 683 602 589	515 504 422 411 334 324 247 238 161 152 86 78	54 42
390 340 823 774 757 697 682 603 588	516 503 423 410 335 323 248 237 662 151 87 77	55 6
889 841 822 775 756 698 681 604 587	517 502 424 409 336 322 219 236 163 150 88 76	56 8 408
898 842 721 776 755 699 680 605 586	518 501 425 408 337 321 250 235 164 149 89 75	57 19 39 1
887 843 820 777 754 706 679 606 585	519 500 426 407 338 320 251 234 165 148 90 74	58 38
886 844 819 778 753 761 678 607 584	520 499 427 406 339 319 252 233 166 147 91 73	59 37
885 345 818 779 752 702 677 668 583	521 498 428 405 540 318 253 232 167 146 92 72	36
784 866 817 780 751 703 676 609 582	522 497 429 404 341 317 254 231 168 145 93 71	1 35
893 847 816 781 750 704 675 610 581	523 496 430 403 342 316 255 230 169 144 94 70	34
882 848 815 782 749 705 674 611 580	524 495 431 402 343 315 256 229 170 143 95 69	33
381 849 814 783 748 706 673 612 579	525 494 432 401 344 314 257 228 171 142 96 63	- 32
880 850 813 784 747 707 672 613 578	526 693 433 400 345 313 258 227 172 141 97 67	31/
879 851 812 785 746 708 671 614 577	527 492 434 399 346 312 259 226 173 140 98 66	
818 352 811 786 745 709 670 615 516	528 491 435 398 347 311 260 225 11,74 139 99 65	W Fair
877 853 810 787 744 710 669 616 515 176 834 809 788 743 711 668 617 574	529 690 436 397 348 310 261 224 175 138 100 64 530 639 437 396 369 262 223 176 137 101 63	276
	330 431	
	337 760	25 6
874 356 307 790 741 713 666 619 512 873 857 306 791 740 714 665 620 511	350 457 34	24
872 858 805 792 739 715 664 621 570	533 486 460 393 352 306 265 220 179 134 104 60 534 485 441 392 353 305 266 219 180 133 105	23 8
371 359 304 793 737 716 663 622 569	446 1.44 1.44 1.44 1.44 1.44 1.44 1.44 1	22 6
80 803 794 737 717 662 623 568	555 484 442 391 354 384 267 218 181 132 106 45 556 483 463 390 355 303 268 217 182 131 107 mg	21%
869 861 802 795 736 718 661 624 SG7	537 482 644 389 356 302 269 216 183 130 108	20
362 362 801 796 735 719 660 625 566	558 481 450 387 357 301 270 215 184 129 109	19
7 367 863 800 797 734 720 659 626 565	539 480 451 317 358 300 271 214 185 128 110	18
766 864 799 798 733 721 658 627 564	540 479 452 386 359 299 272 213 186 127 111	
732 722 657 628 563	541 478 453 385 360 298 273 212 187 126 112	16
723 656 629 562	542 477 454 384 361 297 274 211 188 125 113	16 15 14 13 12 12
724 655 630 561	543 476 455 373 362 296 275 210 189 124	13
725 631 560	544 475 456 382 363 295 276 209 190 123	12
726 653 632 559	545 474 457 381 364 294 277 268 191 122	11 6
727 652 633 558	Sub 473 457 380 365 293 278 267 192 121	10
GARDEN OF 121 652 633 558	547 472 459 379 366 292 279 206 193 120	9 6
REMEMBRANCE 729 650 635 556	548 471 460 578 367 291 280 205 194 119 549 470 461 377 368 290 281 204 195 118	8
730 649 636 555	550 469 462 376 368 290 281 204 195 118 550 469 462 376 369 287 282 263 196 117	
724 655 630 561 631 560 726 652 559 632 557 727 652 633 558 727 650 635 556 730 641 637 554 641 637 641 637 646 644	550 467 462 376 369 287 282 363 196 117 551 462 463 375 370 288 283 202 197 116	#
647 645 641 639		4
646 644 640 638	553 466 465 373 372 286 285 200 199 114	E
LAUN LAWN		
	CAMN HONDRENT MONUMENT LAWN MONUMENT	
Suranuminimum	mannamunumunumunumunumunumunumunumunumun	

Figure 8: The 1967 Yard.